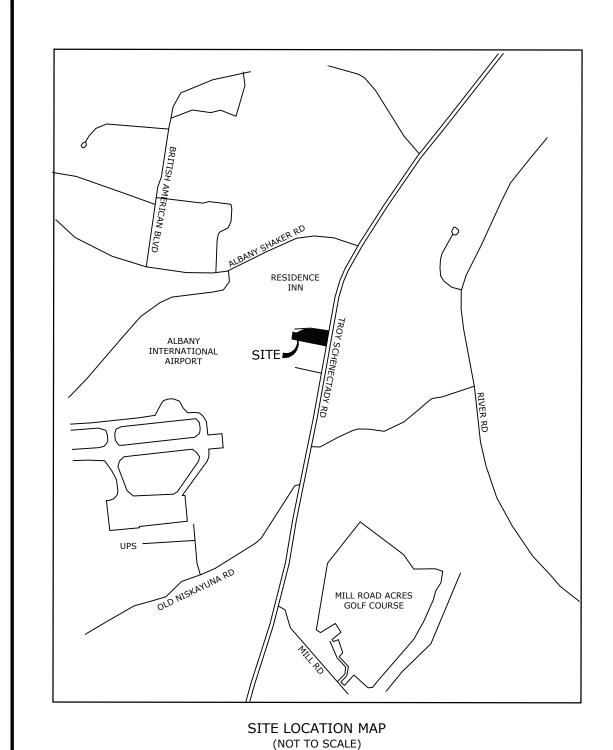
XREFS: NONE




TOWN OF COLONIE

ZONE: COMMERCIAL OFFICE RESIDENTIAL (COR)

	REQUIRED	PROPOSED			
LOT SIZE	20,000 SF MIN.	79,700 SF			
BUILDING HEIGHT	75' MAX.	20' APPROX.			
BUILDING AREA	30,000 SF MAX.	7,437 SF (9.3%)			
PAVEMENT AREA	N/A	37,224 SF (46.7%)			
GREENSPACE AREA	35% MIN.	35,039 SF (44.0%)			
LOT WIDTH	100' MIN.	188'			
FRONT SETBACK	20'	NORTH: 54.7' WEST: 108.5'			
SIDE SETBACK	0'	SOUTH: 250.4' EAST: 33.5' EMPLOYEE SPACES: 7 STACKING SPACES: 12 VACUUMING SPACES: 18			
PARKING	1 SPACE/EMPLOYEE = 7 10 STACKING/BAY = 10				

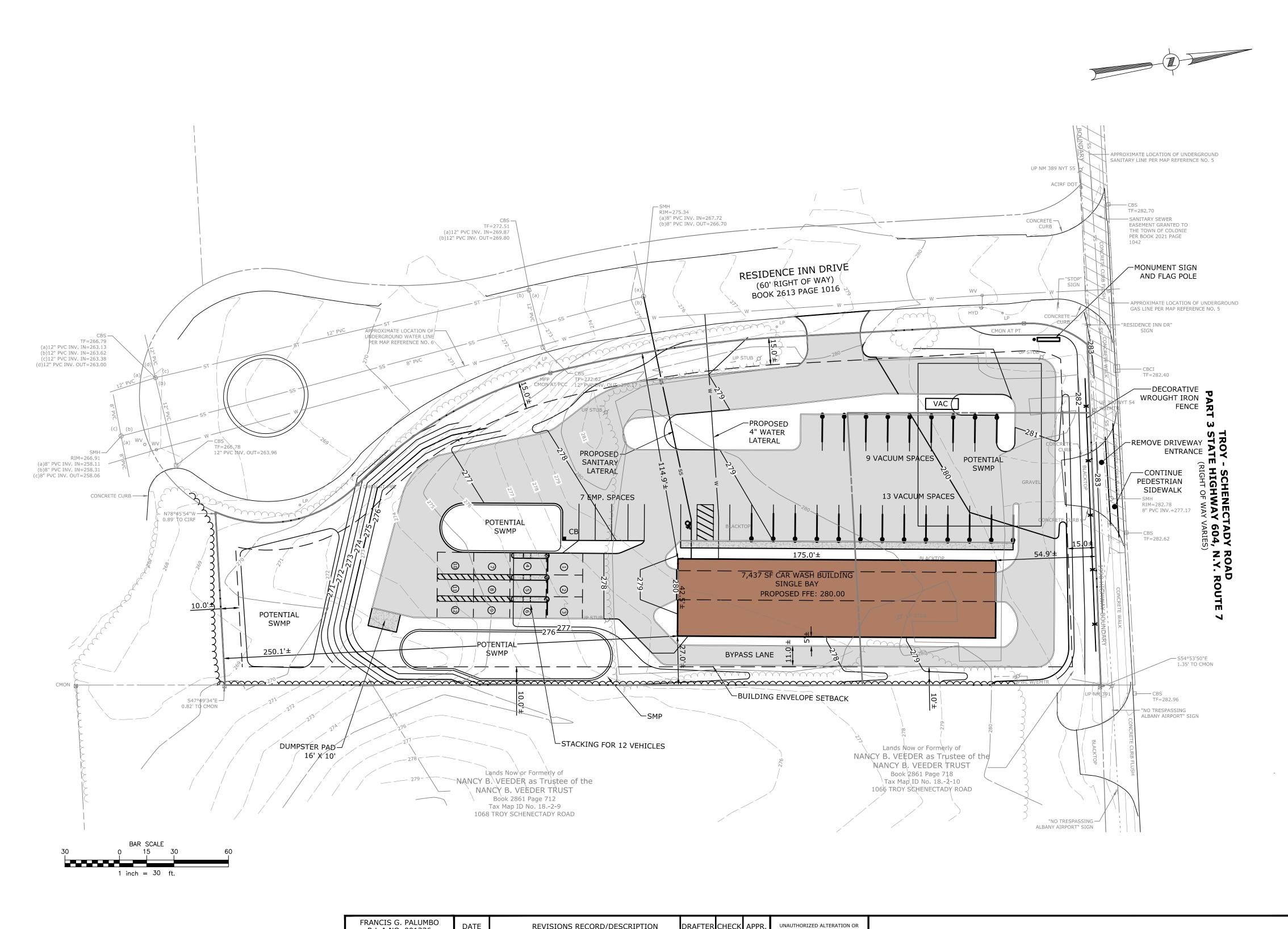
ZONING NOTES:

- 1. THE SITE IS LOCATED COMPLETELY IN THE COMMERCIAL OFFICE RESIDENTIAL (COR)
- 2. NO OTHER ZONING DISTRICTS ARE LOCATED WITHIN 300' IN ANY DIRECTION OF THE PROJECT SITE.
- 3. CURRENT PROPERTIES (TAX ID 18-2-9 & TAX ID 18-2-10) WILL BE MERGED AS PART OF THE PROJECT'S PLANNED IMPROVEMENTS AND APPROVAL.





SCALE: NONE CROSS REFERENCE: NONE



ı	R.L.A NO. 001226	DAIL		REVISIONS RECORD/DESCRIPTION	DRAFILK	CHLCK	APPK.	ADDITION TO THIS DOCUMENT IS A	ı
	-	2/13/18	$\overline{\mathbb{V}}$	REVISED PER CLIENT	ARW	FGP	FGP	VIOLATION OF THE NEW YORK STATE EDUCATION LAW.	l
LANDSCADE	7/27/18	<u> 2</u>	FOR TOWN SUBMISSION	ARW	FGP	FGP	© 2018		
	ERELICIS G PALUE PA		$\boxed{3}$					C.T. MALE ASSOCIATES	
			4					DESIGNED: FGP	
			\triangle					DRAFTED : ARW	TΟ\
			<u>(A)</u>					CHECKED : FGP	
İ	07 001226 PH		\triangle					PROJ. NO : 17.7577	l
	OFNEW		\triangle					SCALE: 1"-30'	
1									4

CONCEPT PLAN

HOFFMAN CAR WASH

1066-1068 TROY SCHENECTADY ROAD

OWN OF COLONIE

50 CENTURY HILL DRIVE, LATHAM, NY 12110 518.786.7400 * FAX 518.786.7299

DATE: MAY 5, 2018

C.T. MALE ASSOCIATES Engineering, Surveying, Architecture & Landscape Architecture, D.P.C.



DWG. NO: 18-0103

ALBANY COUNTY, NEW YORK

PROJECT NUMBER: 14.____